Henriksen Farm for Sale



80.0 Gross Acres +/-; 79.95 tillable acres

W ½ SE ¼ Section 7, Grant Township; All in T97N-R22W Cerro Gordo County Closing date is negotiable

R E Taxes - \$1,860.00

Asking Price - \$800,000.00



Courtside Offices * 23 Third Street NW * Mason City, Iowa 50401 641-424-6983 * Fax 641-424-0318 * Cell # 641-425-0080 www.benchmarkagribusiness.com * Email – <u>fred@benchmarkagribusiness.com</u> This information has been gathered from reliable sources but, Benchmark Agribusiness, Inc. does not guarantee the accuracy. All prospective buyers should do their own research and independently verify any information on which they are going to base their decision to buy.

This property is being sold "AS IS." The property is being sold subject to any easements including road, drainage, utility or other easements of record or pending. The sellers do not warranty or guarantee that existing fences coincide exactly with the rectangular survey lines. Any new fencing, if applicable, will be the responsibility of the purchaser pursuant to lowa statutes.

Benchmark Agribusiness, Inc. is an agent for the Seller.

SPECIAL PROVISIONS:

- 1) Closing date is negotiable.
- 2) Earnest money deposit 10% of sale price.
- 3) The buyer will get outright possession for the 2023 growing season. The 2022 lease will be terminated.
- 4) This sale is not subject to financing.
- 5) The cropland has been enrolled in the ARC/PLC program for the 2022 growing season. It will be the buyer's responsibility to provide the FSA office in their control County a copy of the recorded deed to authorize the FSA to assign the program contract, allotted bases and existing CRP contracts to the buyers.
- 6) The reported tillable acres are based on the Farm Service Agency measurements.
- 7) Real Estate taxes will be pro-rated to date of closing. Unpaid special assessment to be paid by the seller - if applicable. The semi-annual installments due September 30, 2022 and March 31st, 2023 will be paid by the seller with closing proceeds. It will be the buyer's responsibility to pay the September 30, 2023 semi-annual payment.
- 8) If the buyer wants to get on the property prior to the closing for fencing, excavation, demolition, etc., the buyer must get the current tenant's permission. ANY ACTIVITY WILL BE DONE AT THE PROSPECTIVE BUYER'S OWN RISK.

Property Description

SIZE – ~ 80.0 Gross Acres - bare cropland

LEGAL DESCRIPTION – W ½ SE ¼ Section 7, Grant Township; All in T97N-R22W

REAL ESTATE TAXES - \$1,860.00 Estimated

TILLABLE ACRES – ~ 79.95 tillable; no Conservation Reserve Program (CRP) acres; All acres are designated highly erodible (HEL). The FSA Form 156EZ says the Conservation Plan is being "actively applied".

CSR2 ave. - 70.1

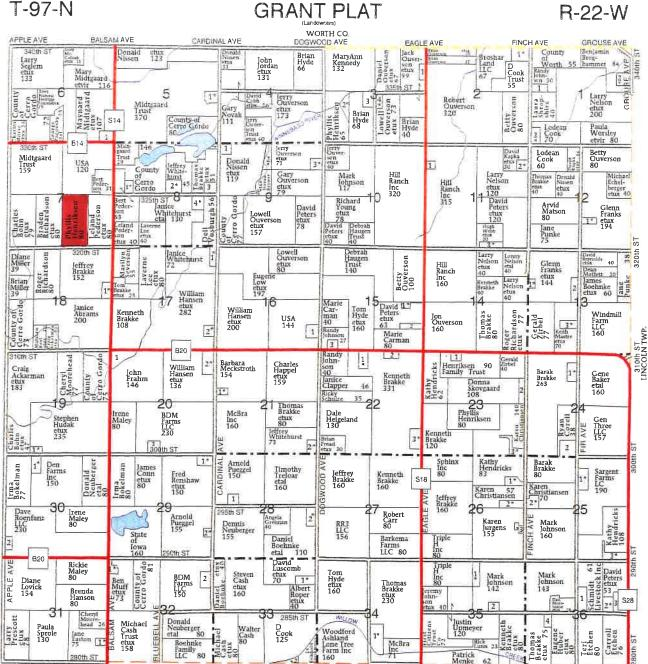
DRAINAGE – FSA Form 156EZ says "tract DOES contain a wetland or farmed wetland".

IMPROVEMENTS – None

MINERAL RIGHTS – None of the mineral rights have been sold off.

POSSESSION - Outright possession available for the 2023 growing season. The 2022 lease will be terminated by the Seller.

EASEMENT - None known.



T-97-N

HANCOCK CO

CLEAR LAKE TWP



- Restricted Use
- Limited Restrictions V
- Exempt from Conservation **Compliance Provisions**

United States

Tract Cropland Total: 79.95 acres

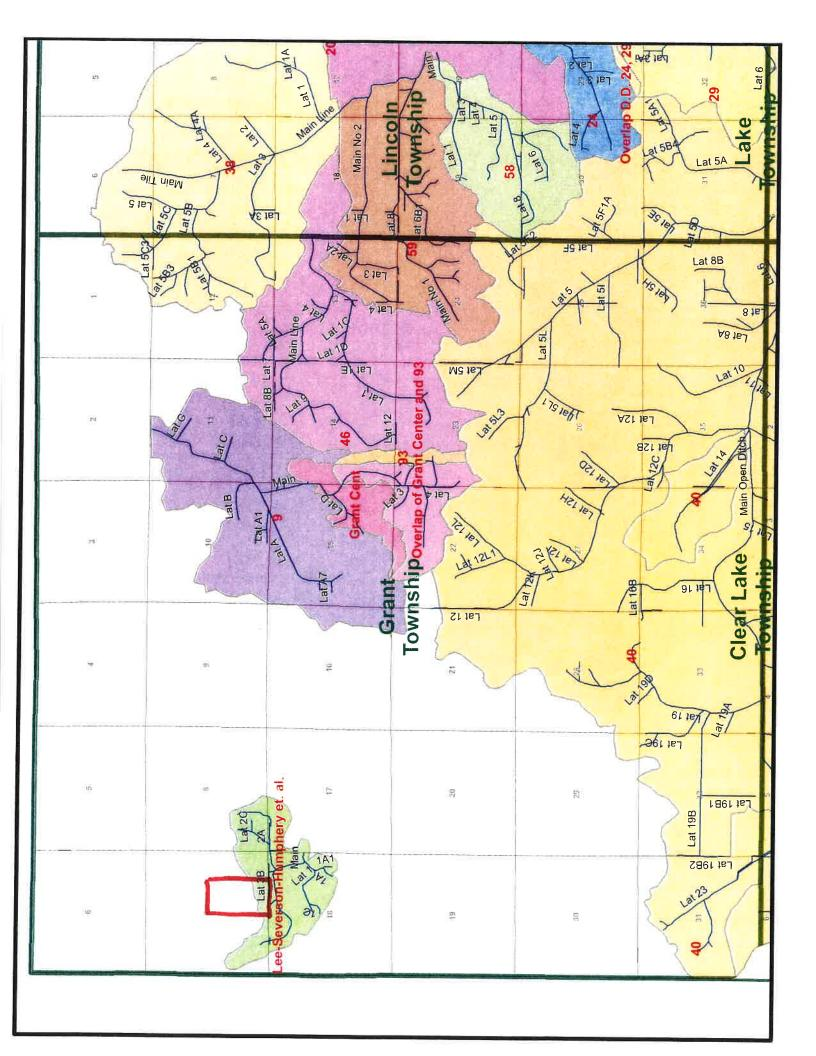
United States Department of Agriculture (USDA) Farm Service Agency (FSA) maps are for FSA Program administration only. This map does not represent a legal survey or reflect actual ownership; rather it depicts the information provided directly from the producer and/or National Agricultural Imagery Program (NAIP) imagery. The producer accepts the data 'as is' and assumes all risks associated with its use. USDA-FSA assumes no responsibility for actual or consequential damage incurred as a result of any user's reliance on this data outside FSA Programs. Wetland identifiers do not represent the size, shape, or specific determination of the area. Refer to your original determination (CPA-026 and attached maps) for exact boundaries and determinations or contact USDA Natural Resources Conservation Service (NRCS).

Soils Map

	5330	36C2	236D2 836 83 83				1 ended 12 13 State:	la	-32	6 0th St	AgriDa	5 any-We Balsan- S14 ata, Inc.
		35 856B	\sim	J			County Locatio Townsh Acres: Date:	: C n: 7- hip: G 79			D	
	236D2 236C Lijij3B	~	107	/ 6	<u>2 AqriData</u>	Inc.	Maps Provide	A G A G A G SI CUSTOM			y°	k NC W
	ata provided by USDA and NRCS.						© AgriData, In	c 2021	*	/ww AgnDa	tainc com	ŝ
Area Sy Code	rmbol: IA033, Soil Area Version: 2 Soil Description	5 Acres	Percent of	CSR2			*i Soybeans		CSR			Soybeans B

Code	Soil Description	Acres	Percent of field	CSR2 Legend	Non-Irr Class *c	*i Corn Bu	*i Soybeans Bu	CSR2**	CSR	Corn Bu	Oats Bu	Soybeans Bu
836C2	Kilkenny clay loam, 6 to 10 percent slopes, moderately eroded	26.11	32.7%		ille	169.6	49.2	62	41	152	81	44
583	Minnetonka silty clay loarn, 0 to 2 percent slopes	16.70	20.9%	5.257	llw	217.6	63.1	82	69			
836B	Kilkenny clay loam, 2 to 6 percent slopes	13.22	16.5%		lle	220.8	64.0	69	66			
236C2	Lester loam, 6 to 10 percent slopes, moderately eroded	12.23	15.3%		lle	192.0	55.7	76	58			
6	Okoboji silty clay loam, 0 to 1 percent slopes	4.45	5.6%		llw	164.8	47.8	59	57			
107	Webster clay loam, 0 to 2 percent slopes	3.66	4.6%		llw	224.0	65.0	86	83			
236D2	Lester loam, 10 to 16 percent slopes, moderately eroded	2.61	3.3%		IVe	163.2	47.3	49	48			
95	Harps clay loam, 0 to 2 percent slopes	0.70	0.9%		llw	198.4	57.5	72	62			
L113B	Reedslake-Le Sueur complex, 1 to 6 percent slopes	0.27	0.3%		lle			85				
			Weigh	ted Average	2.60	193.2	56	70.1	*.	49.6	26.5	14.4

**IA has updated the CSR values for each county to CSR2.
*- CSR weighted average cannot be calculated on the current soils data, use prior data version for csr values.
*i Yield data provided by the ISPAID Database version 8.1.1 developed by IA State University.
*c: Using Capabilities Class Dominant Condition Aggregation Method Soils data provided by USDA and NRCS.



Form: FSA-156EZ



United States Department of Agriculture Farm Service Agency

FARM: 3598 Prepared: 7/6/22 7:38 AM Crop Year: 2022

Abbreviated 156 Farm Record

			DCP Crop D	ata	
Tract 68 Continued					
Crop Name			Base Acres	CCC-505 CRP Reduction Acres	PLC Yield
Corn			34.60	0.00	134
Soybeans			5.51	17.06	41
TOTAL			40.11	17.06	
				NOTES	
Fract Number	:	5766		SI 2 4 4 100 1 1 1 1 1 1 1 1 1	
Fract Number		5766			
escription	;	W2SE4 7-97-22 0			
escription SA Physical Location	:	W2SE4 7-97-22 C IOWA/CERRO GO	ORDO		
Description SA Physical Location NNSI Physical Location	:	W2SE4 7-97-22 0	ORDO		
escription SA Physical Location NSI Physical Location IA Unit Range Number		W2SE4 7-97-22 C IOWA/CERRO GO IOWA/CERRO GO	ORDO ORDO	actively applied	
Description FSA Physical Location NNSI Physical Location BIA Unit Range Number IEL Status	:	W2SE4 7-97-22 C IOWA/CERRO GC IOWA/CERRO GC HEL field on tract.	ORDO ORDO .Conservation system being	actively applied	
Description FSA Physical Location ANSI Physical Location BIA Unit Range Number IEL Status Vetland Status	: : : :	W2SE4 7-97-22 C IOWA/CERRO GC IOWA/CERRO GC HEL field on tract.	ORDO ORDO	actively applied	
Tract Number Description FSA Physical Location ANSI Physical Location BIA Unit Range Number IEL Status Vetland Status VL Violations Dwners		W2SE4 7-97-22 C IOWA/CERRO GC IOWA/CERRO GC HEL field on tract. Tract contains a w None	ORDO ORDO .Conservation system being vetland or farmed wetland		TER TRUST
Description FSA Physical Location ANSI Physical Location BIA Unit Range Number IEL Status Vetland Status VL Violations		W2SE4 7-97-22 C IOWA/CERRO GC IOWA/CERRO GC HEL field on tract. Tract contains a w None	ORDO ORDO .Conservation system being vetland or farmed wetland	actively applied	TER TRUST

Tract Land Data							
Farm Land	Cropland	DCP Cropland	WBP	WRP	CRP	GRP	Sugarcane
79.95	79.95	79.95	0.00	0.00	0.00	0.00	0.00
State Conservation	Other Conservation	Effective DCP Cropland	Double Cropped	MPL	EWP	DCP Ag. Rel Activity	Broken From Native Sod
0.00	0.00	79.95	0.00	0.00	0.00	0.00	0.00

DCP Crop Data					
Crop Name	Base Acres	CCC-505 CRP Reduction Acres	PLC Yield		
Corn	51.40	0.00	134		
Soybeans	28.55	0.00	41		
TOTAL	79.95	0.00			

NOTES

In accordance with Federal civil rights law and U.S. Department of Agriculture (USDA) civil rights regulations and policies, the USDA, its Agencies, offices, and employees, and institutions participating in or administering USDA programs are prohibited from discriminating based on race, color, national origin, religion, sex, gender identity (including gender expression), sexual orientation, disability, age, marital status, family/parental status, income derived from a public assistance program, political beliefs, or reprisal or retaliation for prior civil rights activity, in any program or activity conducted or funded by USDA (not all bases apply to all programs). Remedies and complaint filing deadlines vary by program or incident.

Persons with disabilities who require alternative means of communication for program information (e.g., Braille, large print, audiotape, American Sign Language, etc.) should contact the responsible Agency or USDA s TARGET Center at (202) 720-2600 (voice and TTY) or contact USDA through the Federal Relay Service at (800) 877-8339. Additionally, program information may be made available in languages other than English.

To file a program discrimination complaint, complete the USDA Program Discrimination Complaint Form, AD-3027, found online at http://www.ascr.usda.gov/complaint-filing_cust.html and at any USDA office or write a lotter addressed to USDA and provide in the letter all of the information requested in the form. To request a copy of the complaint form, call (866) 632-9992. Submit your completed form or letter to USDA by: (1) mail: U.S. Department of Agriculture Office of the Assistant Secretary for Civil Rights 1400 Independence Avenue, SW Washington, D.C. 20250-9410; (2) fax: (202) 690-7442; or (3) e-mail: program.intake@usda.gov.



MASON CITY SERVICE CENTER 1415 S MONROE AVE STE B MASON CITY, IA 50401-5615 (641) 424-4452

BECKY HANSON DISTRICT CONSERVATIONIST

Conservation Plan

RON HENRIKSEN 1417 FAIRVIEW AVE SOUTH MILWAUKEE, WI 53172

WARREN BRUNS

OBJECTIVE(S)

Control soil erosion.

Crop

Tract: 5766

Conservation Cover(327)

Establishing and maintaining permanent vegetative cover

	Planned			Applied	
Field	Amount	Month	Year	Amount	Date
11	0.7 ac	11	2018		
12	0.2 ac	11	2018		
13	0.4 ac	11	2018		
14	0.4 ac	11	2018		
Total:	1.7 ac				

Critical Area Planting(342)

Planting vegetation, such as trees, shrubs, vines, grasses, or legumes, on highly erodible or critically eroding areas (does not include tree planting mainly for wood products.) To stabilize the soil, reduce damage from sediment and runoff to downstream areas, and improve wildlife habitat and visual resources.


	Planned			Applied	
Field	Amount	Month	Year	Amount	Date
11	0.7 ac	11	2018		
12	0.2 ac	11	2018		1
13	0.4 ac	11	2018		
14	0.4 ac	11	2018	15	
Total:	1.7 ac				

Residue and Tillage Management, Reduced Till(345)

This system consists of continous CORN. Corn stalks are tilled to leave at least 50% residue on the ground after planting.

	Planned			Applied	
Field	Amount	Month	Year	Amount	Date
1	78.2 ac	11	2018		

CERTIFICATION OF PARTICIPANTS



Wank for B But Warnen Bruns for Bruns Brothers 12-2-18 WARREN BRUNS DATE

CERTIFICATION OF:

DISTRICT CONSERVATIONIST	CONSERVATION DISTRICT
Baly the 12/12/18 BECKY HANSON DATE	CERRO GORDO SOIL & WATER DATE

PUBLIC BURDEN STATEMENT

According to the Paperwork Reduction Act of 1995, an agency may not conduct or sponsor, and a person is not required to respond to a collection of information unless it displays a valid OMB control number. The valid OMB control number for this information collections is 0578-0013. The time required to complete this information collection is estimated to average 45/0.75 minutes per response, including the time for reviewing instructions, searching existing data sources, gathering and maintaining the data needed, and completing and reviewing the collection information.

PRIVACY ACT

The above statements are made in accordance with the Privacy Act of 1974 (5 U.S.C 522a). Furnishing this information is voluntary; however failure to furnish correct, complete information will result in the withholding or withdrawal of such technical or financial assistance. The information may be furnished to other USDA agencies, the internal Revenue Service, the Department of Justice, or other state or federal law enforcement agencies, or in response to orders of a court, magistrate, or administrative tribunal.

USDA NON-DISCRIMINATION STATEMENT

Conservation Plan Map

Field Office: Mason City Agency: USDA-NRCS Assisted By: TROY FAUST

